FOR LEASE, GROUND LEASE OR BUILD TO SUIT > RETAIL

FORMER CVS PHARMACY







EXCELLENT VISIBILITY, PARKING & ACCESS

> PROPERTY HIGHLIGHTS

- 10,900 SF Former CVS (85' x 128') Built in 1988
- Signalized Intersection, Just a ½ Mile East of I-475
- 47 Parking Spaces, Pylon Signage & Drive-Thru Window
- Traffic Count Approximately 20,000 on both Saginaw & Bristol
- 2016 Real Estate Taxes: \$27,000
- Potential Redevelopment Site

> DEMOGRAPHICS

	1 MILE	3 MILE	5 MILE
POPULATION	10,672	56,927	137,200
AVG. INCOME	\$46,065	\$45,376	\$50,315
HOUSEHOLDS	4,476	24,728	58,378

COLLIERS INTERNATIONAL

2 Corporate Drive | Suite 300 Southfield, Michigan 48076

For More Information Call:

LOU FRANGO
PHONE 248 540 1000 EXT 1678
EMAIL lou.frango@colliers.com



colliers.com/detroit









FOR LEASE, GROUND LEASE OR BUILD TO SUIT > RETAIL

FORMER CVS PHARMACY





> AERIAL WITH TRAFFIC COUNTS



Colliers International has prepared this document for advertising or general information only. Information contained herein has been obtained from sources deemed reliable.

We have no reason to doubt its accuracy but we cannot guarantee it. All properties subject to change or withdrawal without notice.

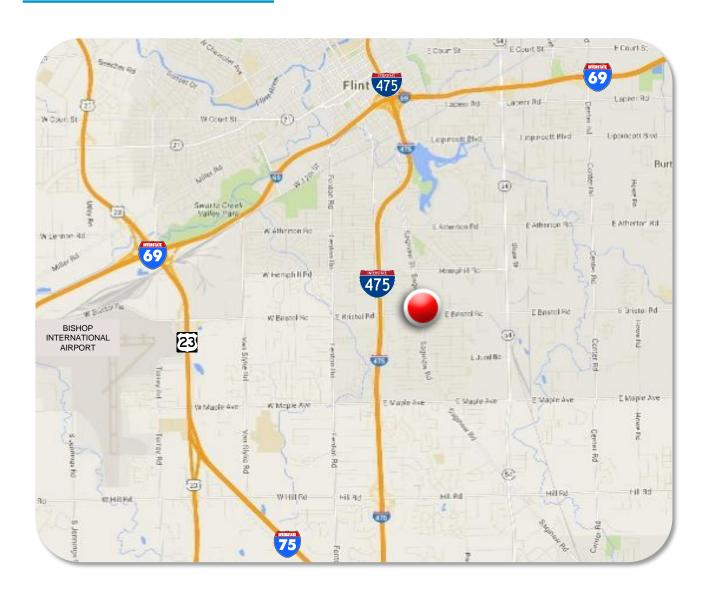


FORMER CVS PHARMACY



3525 SAGINAW ROAD | BURTON, MICHIGAN

> LOCATION MAP



Colliers International has prepared this document for advertising or general information only. Information contained herein has been obtained from sources deemed reliable.

We have no reason to doubt its accuracy but we cannot guarantee it. All properties subject to change or withdrawal without notice.

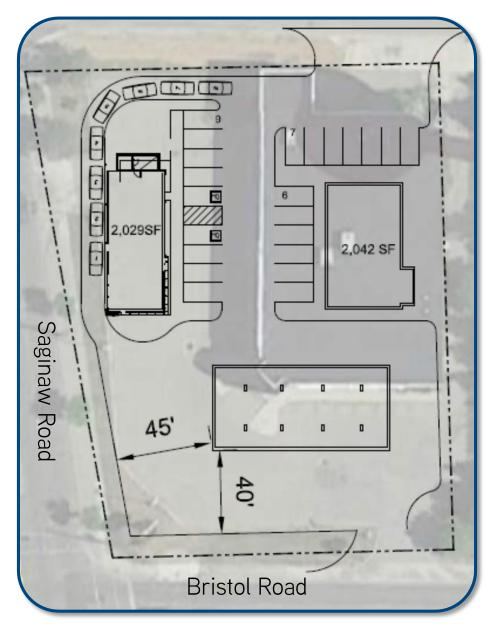


FORMER CVS PHARMACY



3525 SAGINAW ROAD | BURTON, MICHIGAN

CONCEPTUAL PLAN



Colliers International has prepared this document for advertising or general information only. Information contained herein has been obtained from sources deemed reliable

We have no reason to doubt its accuracy but we cannot guarantee it. All properties subject to change or withdrawal without notice.



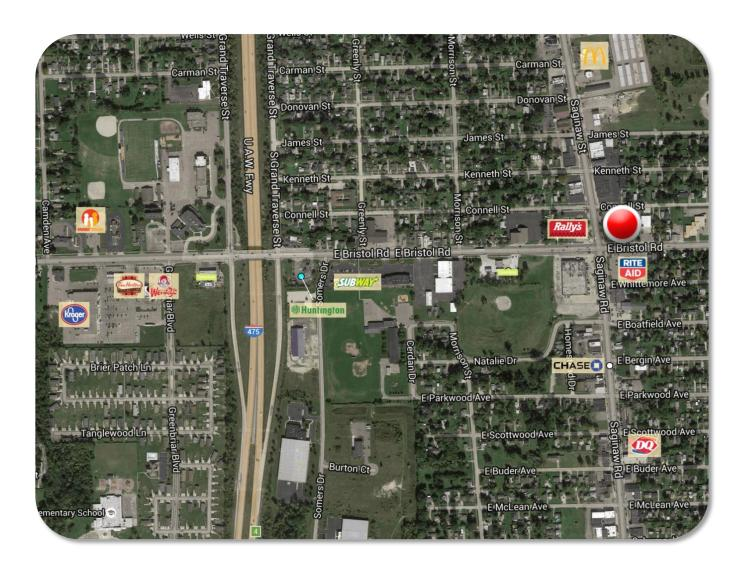
FOR LEASE, GROUND LEASE OR BUILD TO SUIT > RETAIL

FORMER CVS PHARMACY





> AREA MERCHANT MAP



Colliers International has prepared this document for advertising or general information only. Information contained herein has been obtained from sources deemed reliable.

We have no reason to doubt its accuracy but we cannot guarantee it. All properties subject to change or withdrawal without notice.

LOU FRANGO
PHONE 248 540 1000 EXT 1678
EMAIL lou.frango@colliers.com



COLLIERS INTERNATIONAL 2 Corporate Dr. | Suite 300 Southfield, Michigan 48076

SUMMARY PROFILE

2000-2010 Census, 2017 Estimates with 2022 Projections

Calculated using Weighted Block Centroid from Block Groups



Lat/Lon: 42.9748/-83.6727

LavLoi	LayLoll. 42.9746/-65.0727					
3525	Saginaw Rd	1 mi radius	3 mi radius	5 mi radius		
Burto	n, MI 48529					
POPULATION	2017 Estimated Population	10,672	56,927	137,200		
	2022 Projected Population	10,107	55,478	136,284		
	2010 Census Population	11,153	59,455	143,819		
	2000 Census Population	11,983	63,030	153,472		
	Projected Annual Growth 2017 to 2022	-1.1%	-0.5%	-0.1%		
	Historical Annual Growth 2000 to 2017	-0.6%	-0.6%	-0.6%		
	2017 Median Age	33.9	36.5	36.6		
	2017 Estimated Households	4,476	24,728	58,378		
HOUSEHOLDS	2022 Projected Households	4,421	25,104	60,305		
	2010 Census Households	4,453	24,608	58,341		
	2000 Census Households	4,906	26,313	62,203		
	Projected Annual Growth 2017 to 2022	-0.2%	0.3%	0.7%		
	Historical Annual Growth 2000 to 2017	-0.5%	-0.4%	-0.4%		
RACE AND ETHNICITY	2017 Estimated White	82.3%	67.2%	65.6%		
	2017 Estimated Black or African American	11.9%	26.4%	27.7%		
	2017 Estimated Asian or Pacific Islander	0.5%	1.0%	1.4%		
	2017 Estimated American Indian or Native Alaskan	0.7%	0.5%	0.5%		
	2017 Estimated Other Races	4.6%	4.8%	4.8%		
	2017 Estimated Hispanic	4.0%	3.9%	4.2%		
INCOME	2017 Estimated Average Household Income	\$46,065	\$45,376	\$50,315		
	2017 Estimated Median Household Income	\$34,596	\$37,178	\$41,601		
	2017 Estimated Per Capita Income	\$19,442	\$20,042	\$21,696		
	2017 Estimated Elementary (Grade Level 0 to 8)	2.5%	3.0%	2.9%		
EDUCATION (AGE 25+)	2017 Estimated Some High School (Grade Level 9 to 11)	12.4%	9.5%	8.8%		
	2017 Estimated High School Graduate	40.2%	34.5%	33.1%		
	2017 Estimated Some College	27.3%	27.9%	27.6%		
	2017 Estimated Associates Degree Only	8.3%	9.2%	9.4%		
	2017 Estimated Bachelors Degree Only	6.8%	10.3%	11.4%		
	2017 Estimated Graduate Degree	2.6%	5.6%	6.7%		
SS	2017 Estimated Total Businesses	441	2,767	6,762		
BUSINESS	2017 Estimated Total Employees	3,095	30,061	80,428		
	2017 Estimated Employee Population per Business	7.0	10.9	11.9		
	2017 Estimated Residential Population per Business	24.2	20.6	20.3		