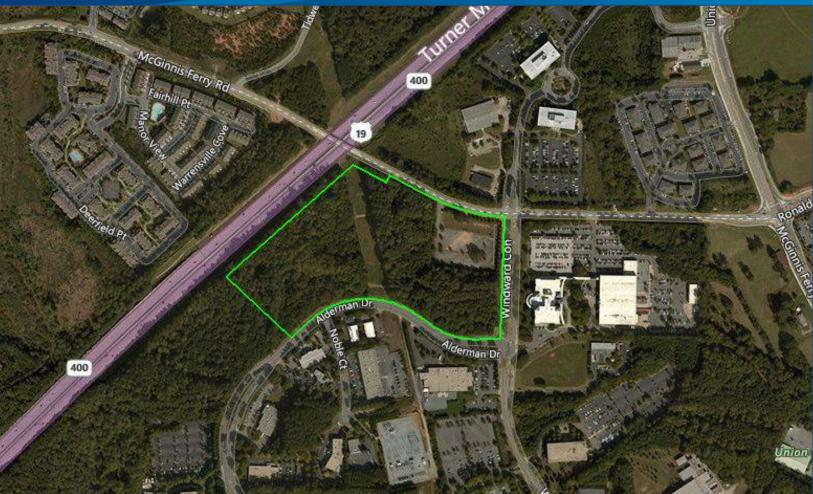
+/-26 ACRES > FOR SALE

MIXED USE DEVELOPMENT SITE

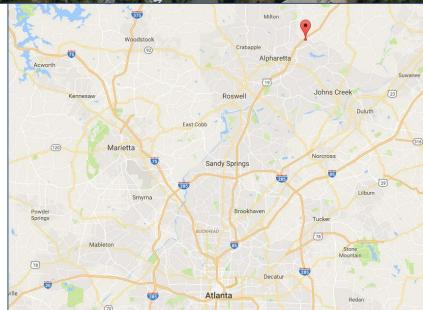
CITY OF ALPHARETTA, FULTON COUNTY, GA 30005





PROPERTY FEATURES

- » +/-26 Acres
- » Zoned: CUP
- » All Utilities Available
- » Excellent GA-400 Visibility



COLLIERS INTERNATIONAL Promenade, Suite 800 1230 Peachtree St NE Atlanta, GA 30309-3574 www.colliers.com

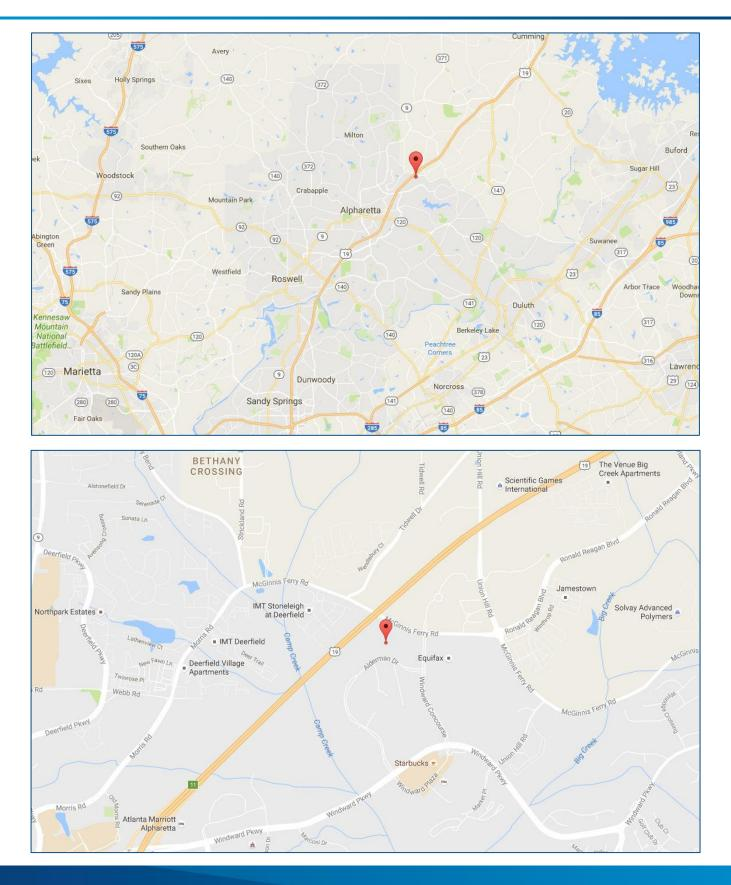
ROB JORDAN, SVP +1 404 574 1062 Direct rob.jordan@colliers.com

1275 McGINNIS FERRY > SITE DESCRIPTION

> Size:	+/-26.13 acres			
> Location:	1275 McGinnis Ferry Rd, Alpharetta, GA 30005 Property located at the southwest corner of McGinnis Ferry Rd/ Windward Concourse intersection			
> Zoning:	CUP (Community Unit Plan)			
> Demographics:	Population Total Employees Average Household Income	1 Mile Radius 7,554 22,173 \$ 111,118	<i>3 Mile Radius</i> 60,381 77,530 \$ 126,238	5 Mile Radius 154,963 138,150 \$ 136,083
> Traffic Counts:	90,400 VPD (2015) on GA-400 2,980 VPD (2015) on Alderman Dr 8,640 VPD (2015) on McGinnis Ferry Rd			
> Utilities:	8" DIP Sanitary Sewer (on site) 8" DIP Water Main (on site)			
> Schools:	Alpharetta High School (5 out of 5 rating on schooldigger.com) Webb Bridge Middle School (5 out of 5) Creek View Elementary School (5 out of 5)			



1275 MCGINNIS FERRY > LOCATION



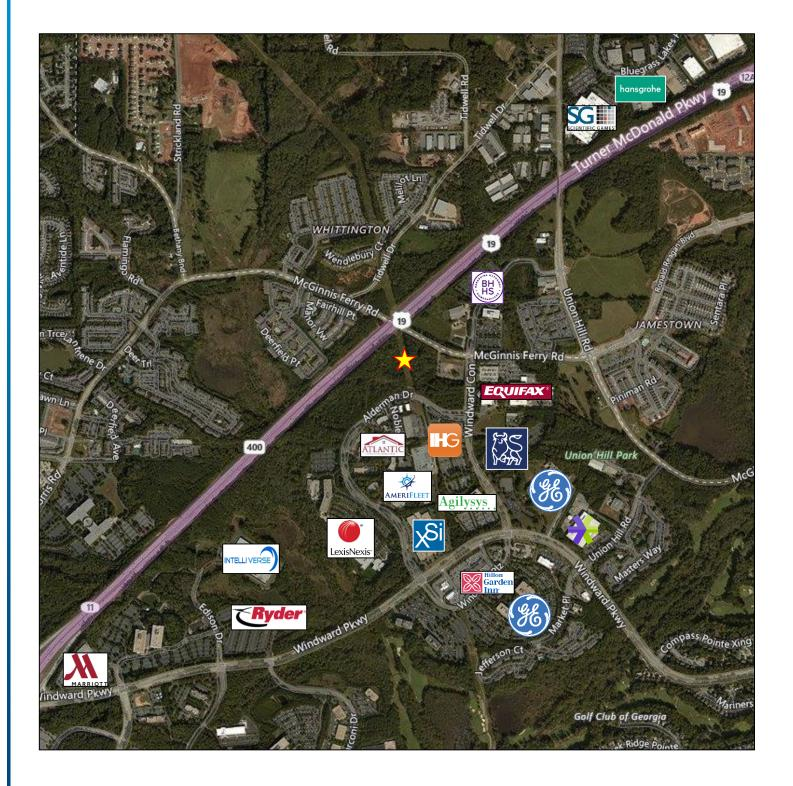


1275 McGINNIS FERRY



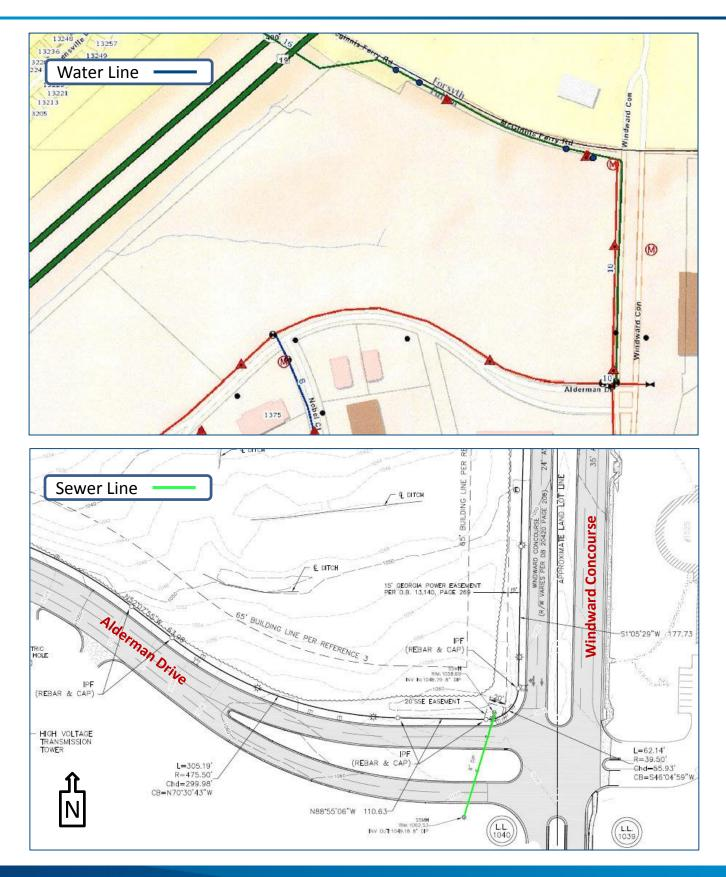


1275 McGINNIS FERRY





1275 McGINNIS FERRY > UTILITIES





1275 McGinnis Ferry > Roadways

