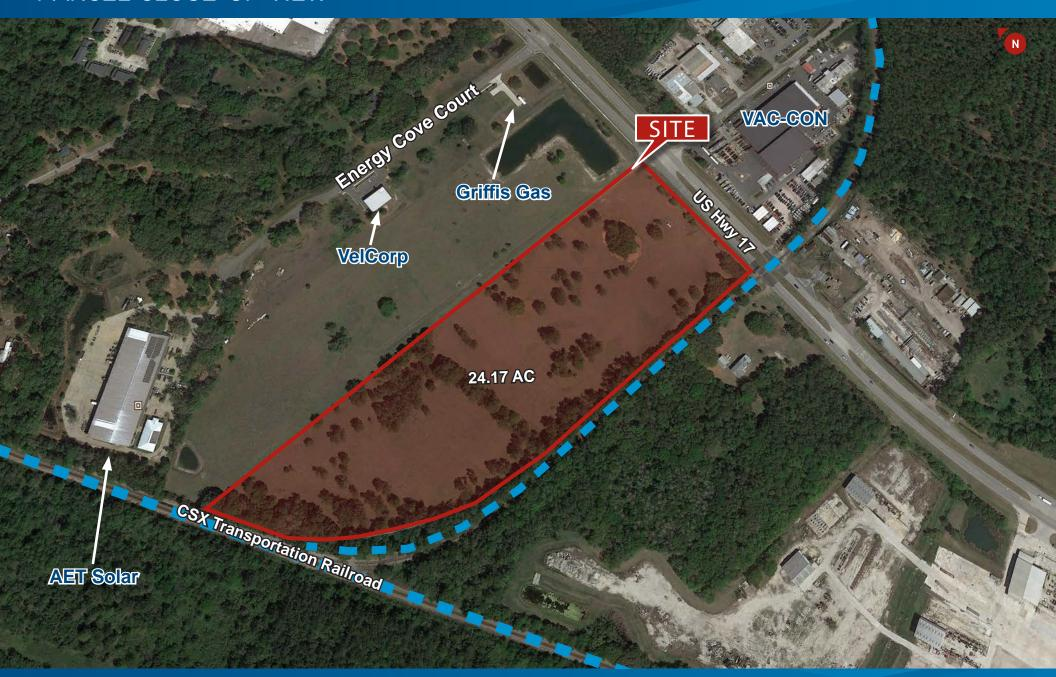


PARCEL CLOSE-UP VIEW



PROPERTY OVERVIEW & PLAT MAP

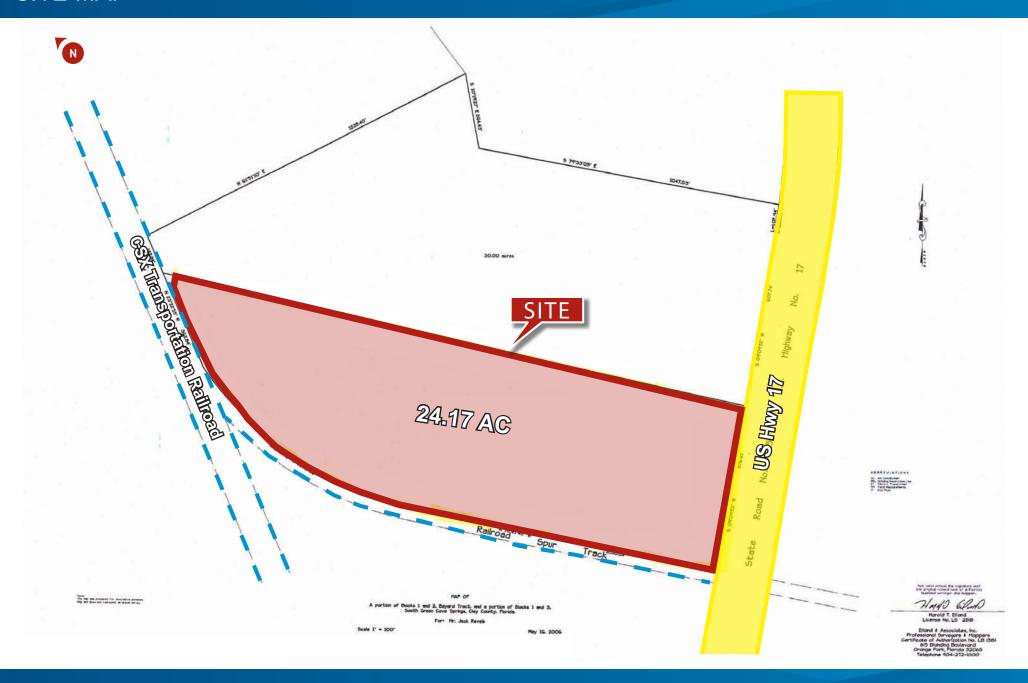
Property Details

Address	US Highway 17 S., Green Cove Springs, FL
Size	24.17± AC
Property Type	Unimproved Industrial land
Rail Access	CSX
Location Details	Adjacent to the Reynolds Regional Airport; Close to Reynolds Industrial Park. Neighboring the site is a CSX active rail line that runs east across US-17 into Reynolds Airpark
Usage	Warehouse, Distribution, Manufacturing and similar Industrial uses
Frontage	576.61'
Parcel ID	38-06-26-016579-000-00
County	Clay
Asking Price	\$2,200,000

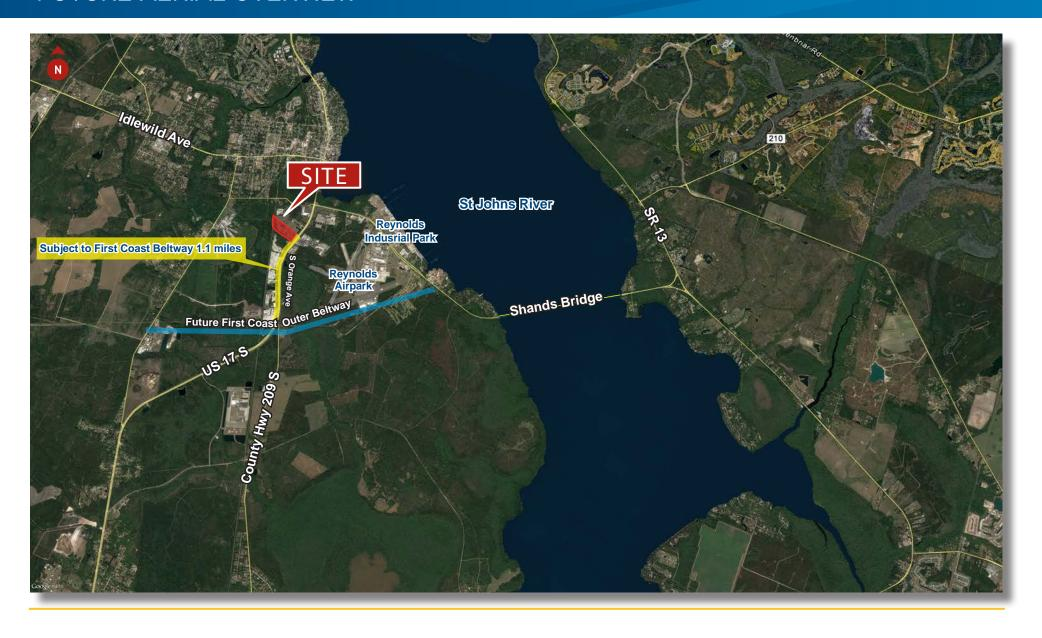


253] **253**]

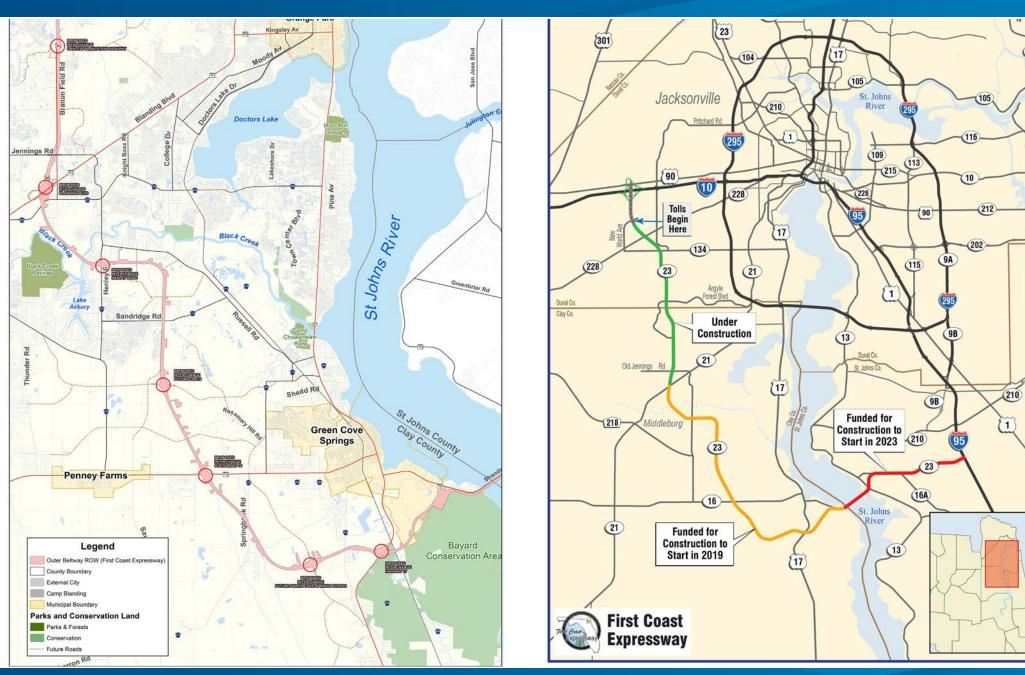
SITE MAP



FUTURE AERIAL OVERVIEW



FIRST COAST EXPRESSWAY



AERIAL OVERVIEW



This document has been prepared by Colliers International for advertising and general information only. Colliers International makes no guarantees, representations or warranties of any kind, expressed or implied, regarding the information including, but not limited to, warranties of content, accuracy and reliability. Any interested party should undertake their own inquiries as to the accuracy of the information. Colliers International excludes unequivocally all inferred or implied terms, conditions and warranties arising out of this document and excludes all liability for loss and damages arising there from. This publication is the copyrighted property of Colliers International and/or its licensor(s). ©2018. All rights reserved.



COLLIERS INTERNATIONAL | NORTHEAST FLORIDA 76 S. Laura Street | Suite 1500 Jacksonville, FL 32202 www.colliers.com/jacksonville